IMSMA as a managerial tool

The application in Kosovo




Daniel Eriksson

Former Head of IT dept
UNMIK MACC


IMSMA in Kosovo

- Version 1.2
- Customized
 - Similar to version 2.1




Managerial Benefits

- Ordinary mapping benefits
 - Up-to-date data
 - Homogenous data
 - Geographic overview
- Decision support benefits
 - Monitoring
 - Planning



Monitoring

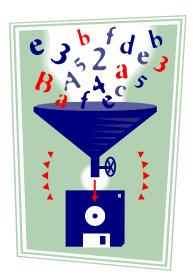
- Near real-time statistics
- Progress
 - Asset status
 - Task status
- Situation
 - Automated reports
- Quality
 - Through quality assurance reports



Planning

Tasks

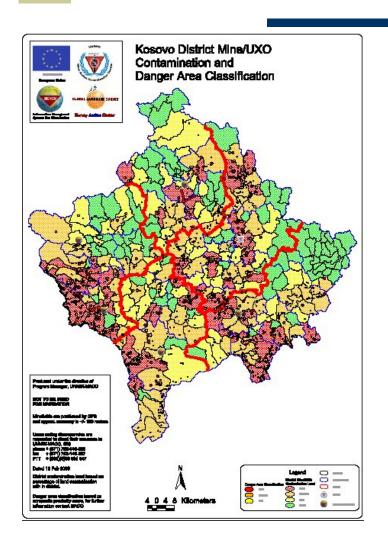
- Clearance
- Mine awareness
- Victim assistance

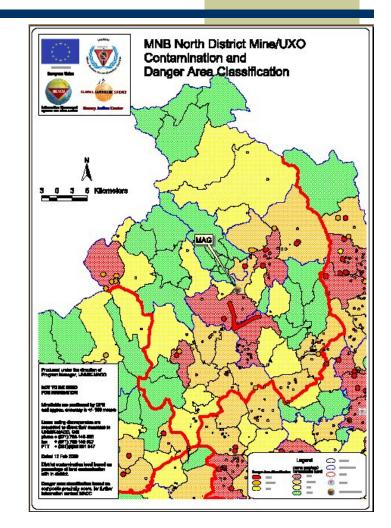


Short term

- Task readiness
- Long term
 - Task priority
 - Administrative area priority

Printout Examples





QUESTIONS

Daniel Eriksson

daniel.eriksson@jrc.it

Prioritisation Process

- Automated
- Score given for Proximity of:
 - Roads and Urban areas (Social Space)
 - Agricultural areas
 - Forestry areas
 - Civilian incidents

